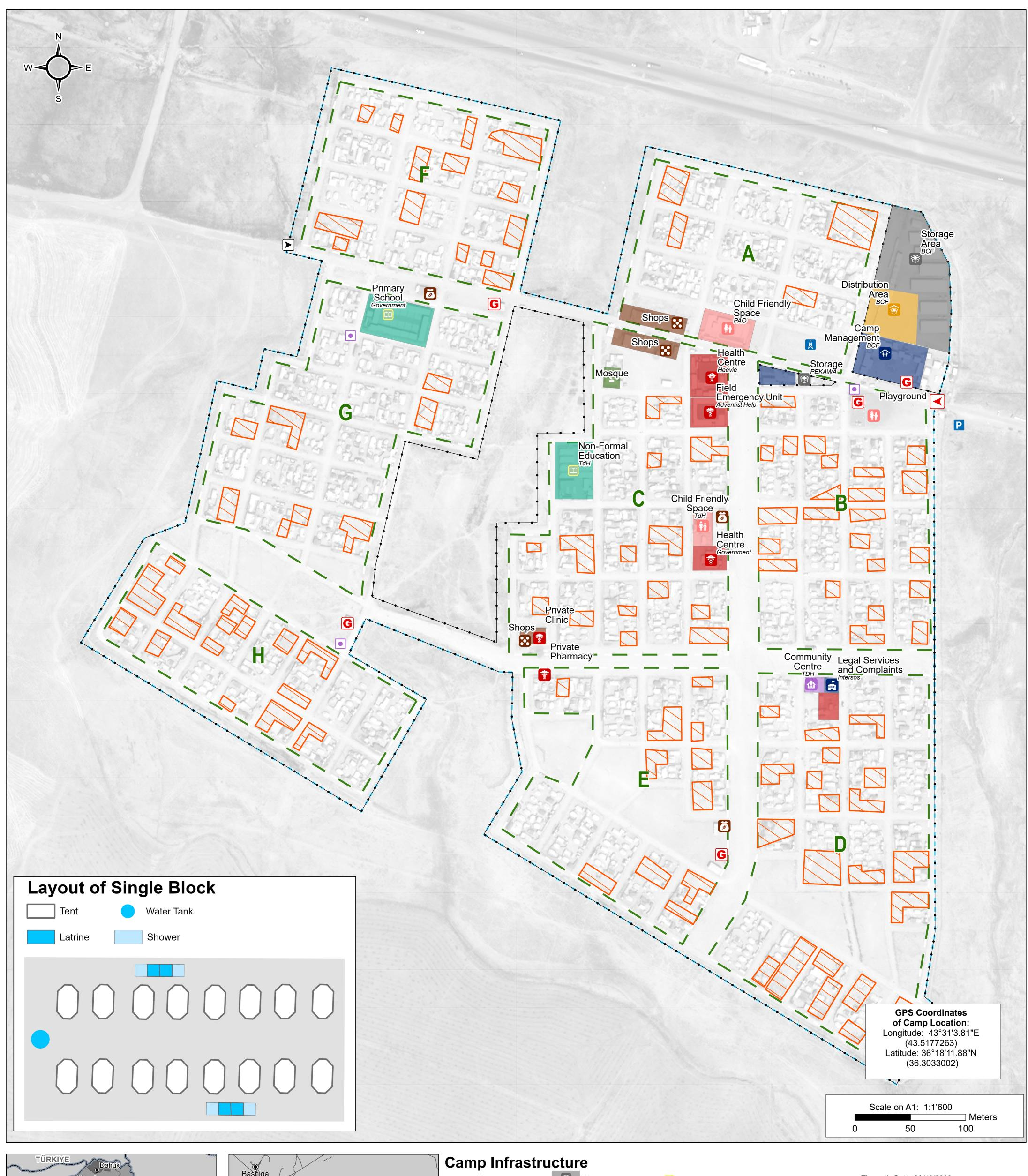


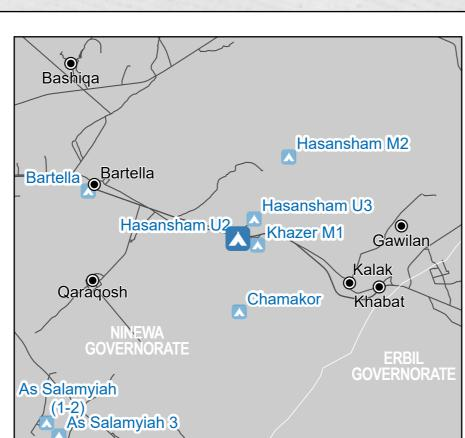
IRAQ - Ninewa - Hasansham U2 Camp

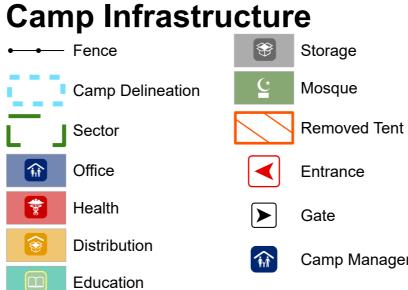
For Humanitarian Purposes Only Production date: 26 October 2023

General Infrastructure - Updated 23 October 2023





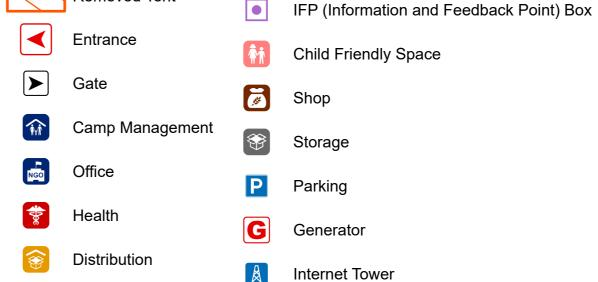




Community Area

Service

Child Friendly Space



Education

Community Area

Thematic Data: 23/10/2023 _REACH Administrative boundaries: GADM, OCHA

Satellite Imagery: WorldView-2 from 21/07/2020 Copyright: © 2020, Digital Globe Source: US Department of State, Humanitarian Information Unit, NextView License

Coordinate System: WGS 1984 UTM Zone 38N

Contact: reach.mapping@impact-initiatives.org File: REACH_IRQ_Map_IDP_Hasansham U2_23Oct2023

Note: Data, designations and boundaries contained on this map are not warranted to be error-free and do not imply acceptance by the REACH partners, associates or donors mentioned on this map.

