WASH Site Profile - Camp 01W

Ukhia, Cox's Bazar, Bangladesh (October 2018) GPS Coordinates: 92.1523, 21.2134



Summarv This profile provides an overview of water, sanitation and hygiene (WASH) infrastructure within Camp 01W in Ukhia, Cox's Bazar. Primary data for this round was collected from 17 September to 22 October 2018.1 Findings should

be considered indicative only. Full camp dataset is available on HDX.

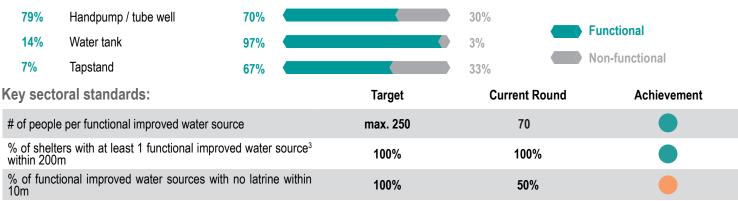
WASH Sector

Cox's Bazar

Site Overview		Key WASH Infrastructure		Location Map
# of individuals:	40,480	# of latrines:	1,369	Ukhia
# of households:	9,342	(% functional and safe ²):	(72%)	Myanmar
# of shelters: # of individuals per shelter:	6,842 6	 # of improved water sources.³ (% functional): # of washrooms: 	787 (74%) 752	Telorar

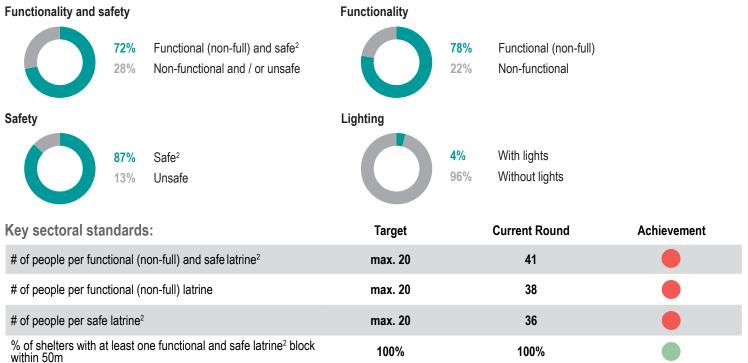
Water Access

Three most commonly identified types of water points, by functionality:



Sanitation

Latrine characteristics:



Targets based on long term WASH Sector Standards / Indicators for the Rohingya response, Sphere Minimum Standards as well as Department of Public Health and Environment (DPHE) Minimum Standards.
Minimum standard/indicator reached,
75%-99% minimum standard/indicator reached,
50-74% minimum standard/ indicator reached, Less than 50% of minimum standard/indicator reached.

1. REACH enumerators conducted a full sweep of all sites and camps (as per boundaries defined by ISCG) and used an Open Data Kit (ODK) form to log all key infrastructure observed during this sweep, with further

details to be logged for WASH infrastructure.

Safe refers to fully covered latrines (i.e. a latrine with four walls, a roof and a lockable door).
 This includes handpumps / tube wells, tapstands and water tanks.



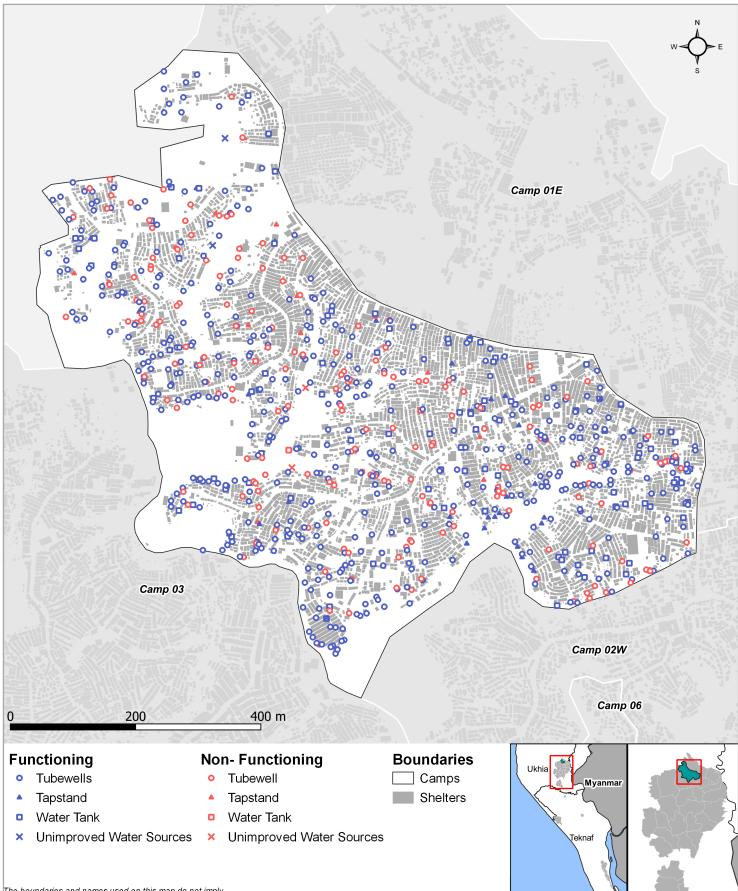




WASH Site Profile - Camp 01W Ukhia, Cox's Bazar, Bangladesh (October 2018) GPS Coordinates: 92.1523, 21.2134



Water Access



The boundaries and names used on this map do not imply official endorsement or acceptance by the United Nations



For more information, please contact REACH: bangladesh@reach-initiative.org

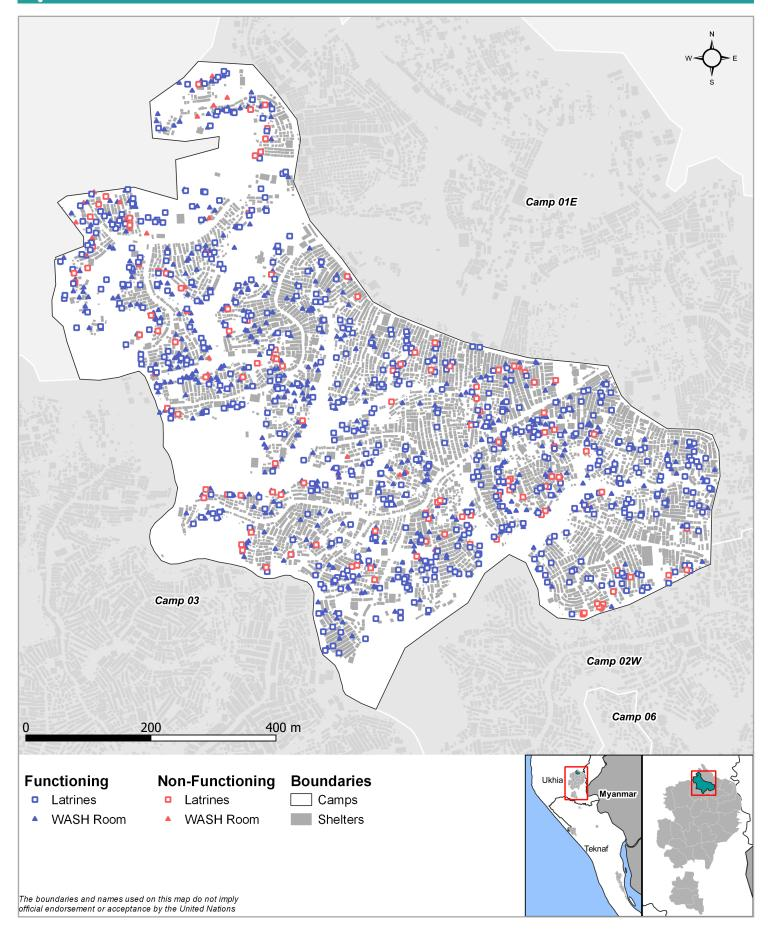
2



WASH Site Profile - Camp 01W Ukhia, Cox's Bazar, Bangladesh (October 2018) GPS Coordinates: 92.1523, 21.2134



Sanitation





For more information, please contact REACH: bangladesh@reach-initiative.org