
CAMP COORDINATION AND CAMP MANAGEMENT



**GPS Coordinates** of Camp Location: Longitude: 43° 8' 13.65" E (43.137125) Latitude: 33° 23' 55.6" N (33.398778)

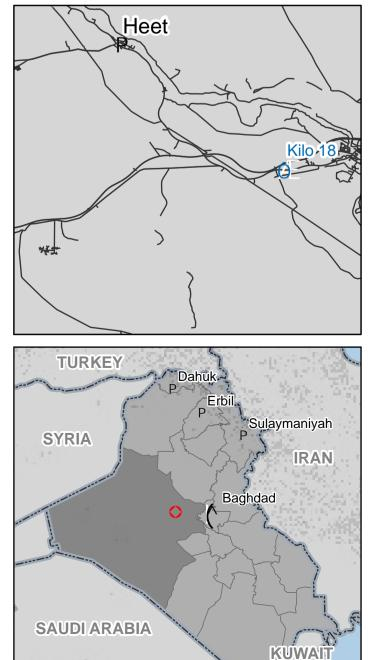
Thematic Data: 10/08/2018 - REACH Administrative boundaries: GADM

Satellite Imagery: Pleiades from 19/10/2017 Copyright: © CNES. Source: Airbus DS

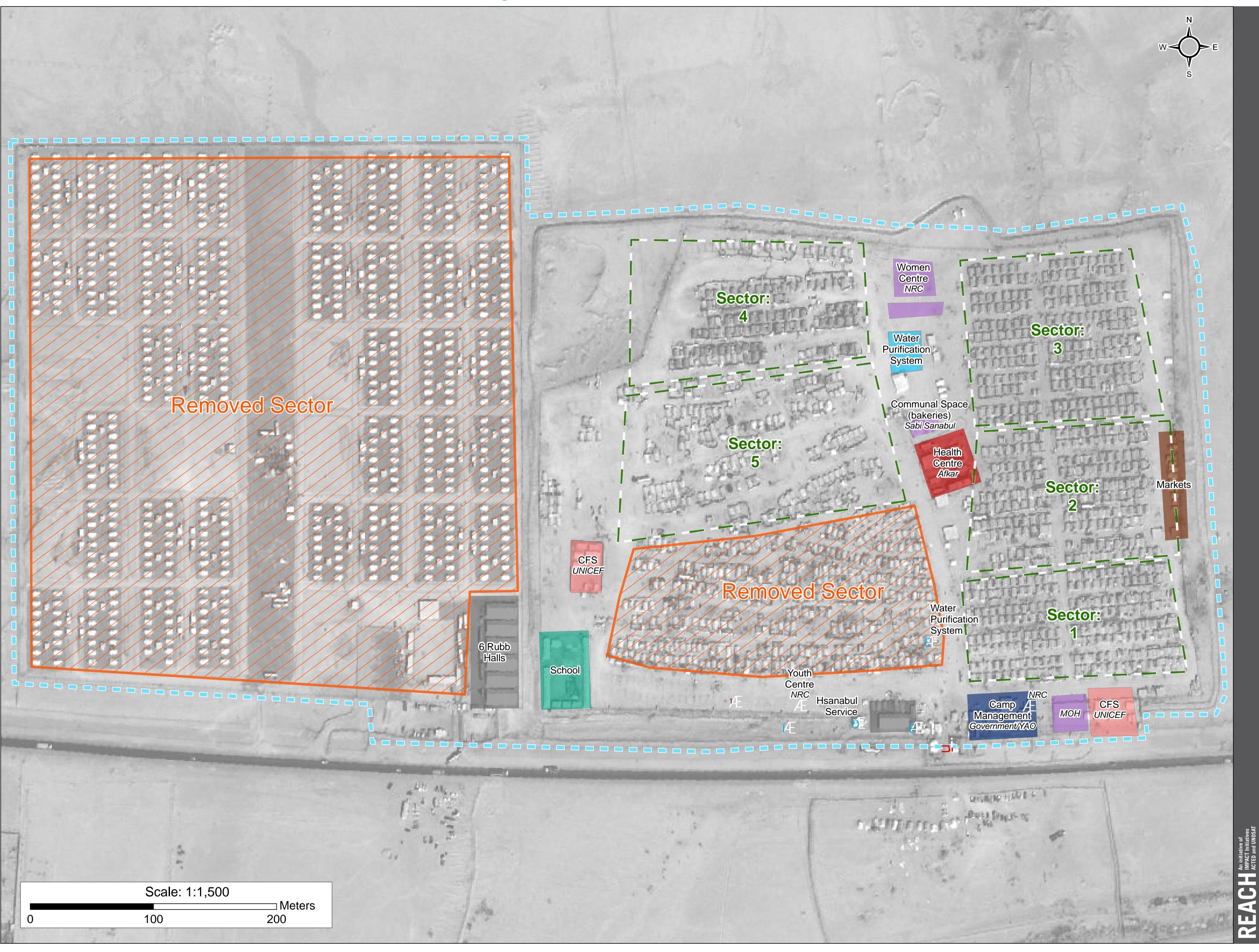
Projection: WGS 1984 UTM Zone 38N

Contact : iraq@reach-initiative.org File: IRQ\_Map\_IDP\_Kilo18\_10Aug2018

Note: Data, designations and boundaries contained on this map are not warranted to be error-free and do not imply acceptance by the REACH partners, associates or donors mentioned on this map.



## **IRAQ - Anbar Governorate - Kilo 18 Camp** *General Infrastructure - Updated 10 August 2018*



## For Humanitarian Purposes Only Production date: 10 August 2018