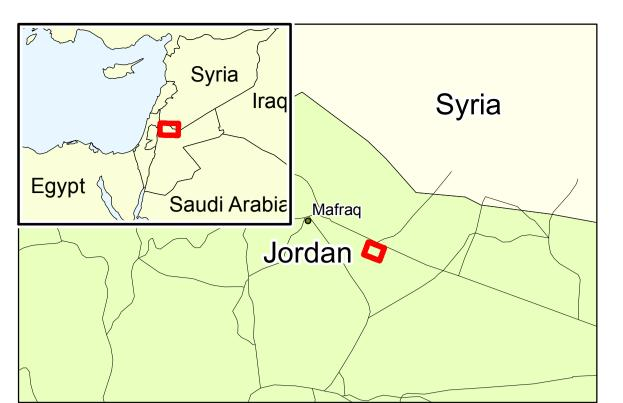
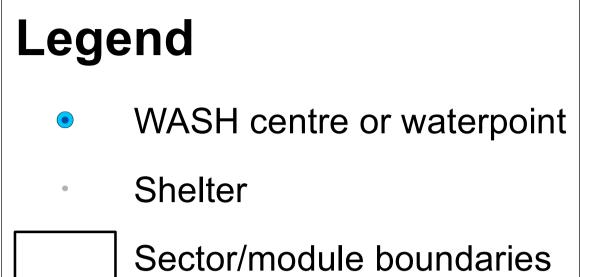
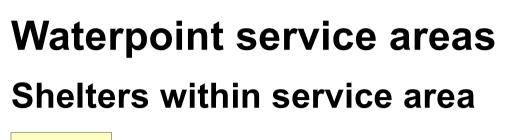
## Al Zaatari Refugee Camp - Shelters per waterpoint: 26-02-2013

Production Date: 31/03/2013 **Draft version - work in progress** For Humanitarian Relief Purposes Only







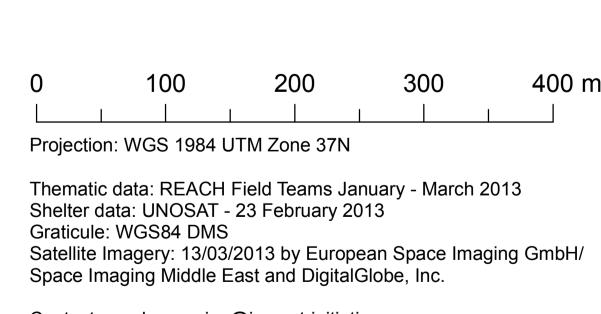
135 - 228

91 - 134 57 - 90

This map was created by drawing service areas around waterpoints (standalone water tanks and WASH centres) based on an assumption that people in the camp always try to use the waterpoint closest to their shelter.

Shelters within each service area were counted to indicate load per waterpoint.





## Contact: reach.mapping@impact-initiatives.org

Note: Data, designations and boundaries contained on this map are not warranted to error-free and do not imply acceptance by the REACH partners, associates or donors mentioned on this map.

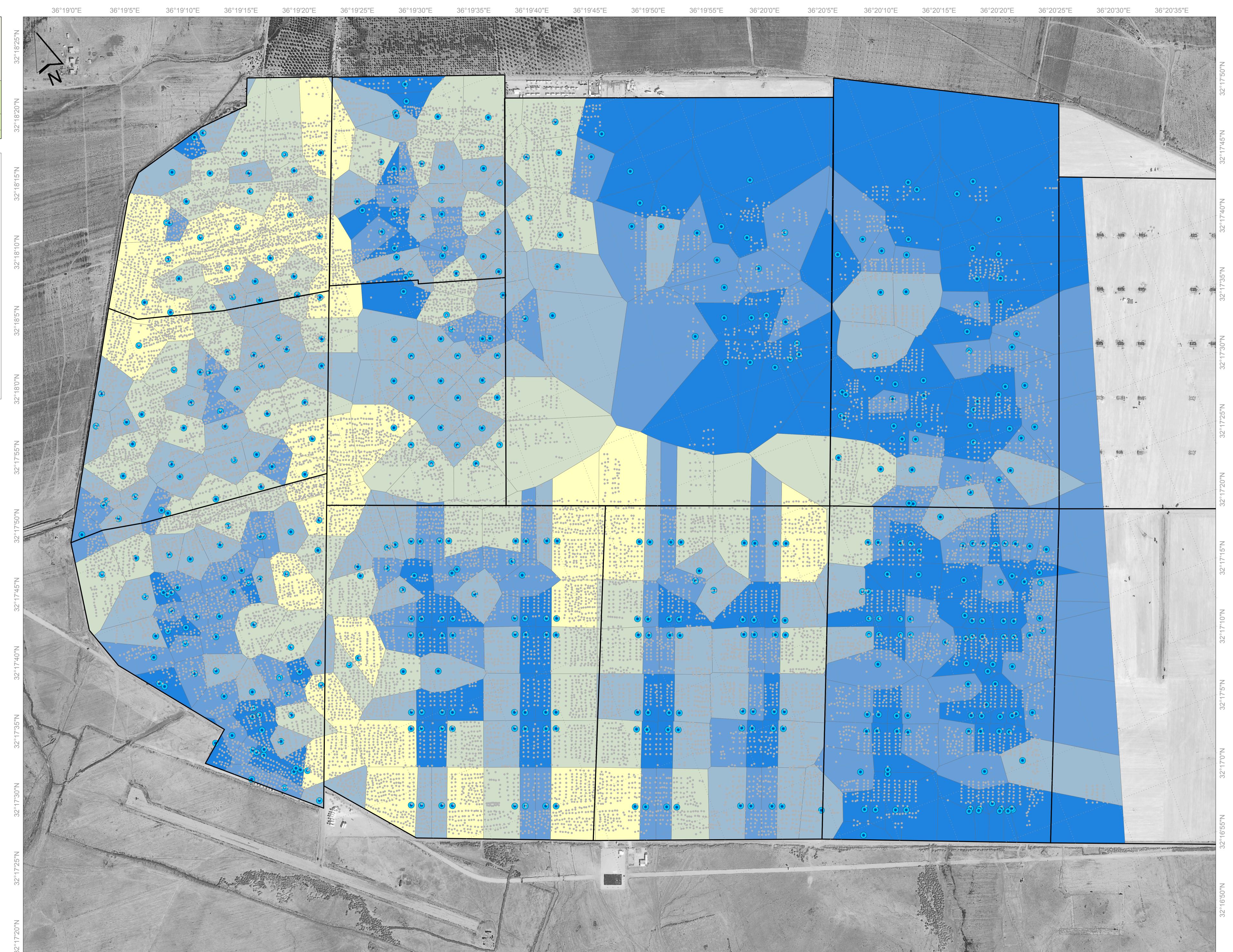
## A product of



## In partnership with







36°19'25"E