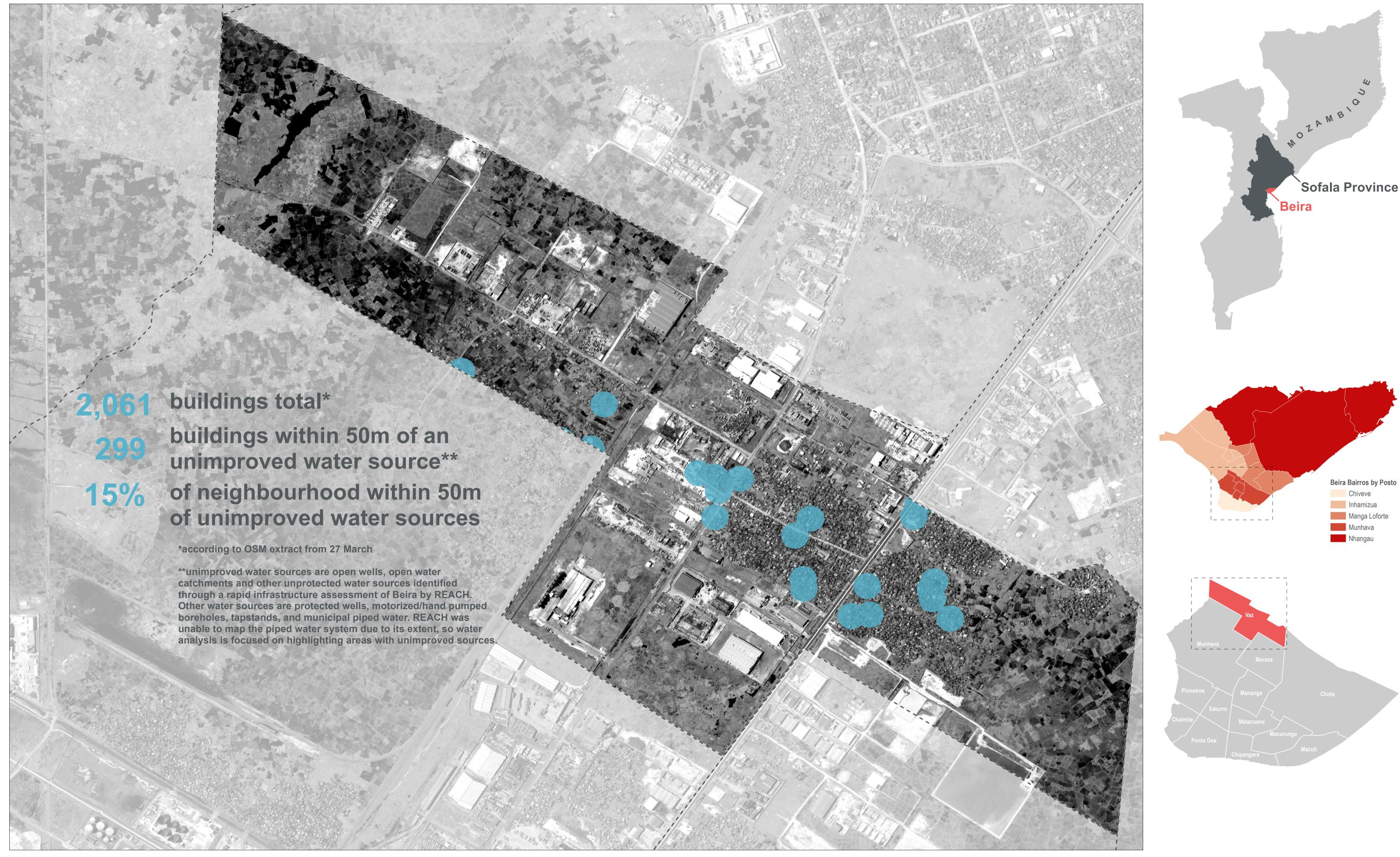
MOZAMBIQUE - Beira City Vaz - Unimproved Water Sources - As of 17 April 2019

For Humanitarian Purposes Only Production date: 25 April 2019

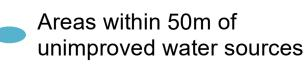


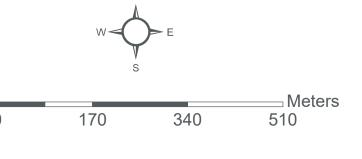
Data sources:
Water Infrastructure - REACH
Beira Bairros - INGC
Administrative Boundaries (0-3) - OCHA
Satellite Imagery: WorldView-2 from 26 March 2019
Copyright: ©DigitalGlobe 2019

Administrative Boundaries (0-3) - OCHA
Satellite Imagery: WorldView-2 from 26 March 2019
Copyright: ©DigitalGlobe 2019
Source: US Dept of State Humanitarian Information Unit, NextView License



- - · Bairros





Coordinate System:GCS WGS 1984
File: MOZ_Map_CycloneIda_WaterAnalysis_Vaz_25APR2019
Contact: reach.mapping@impact-initiatives.org

Note: Data, designations and boundaries contained on this map are not warranted to be error-free and do not imply acceptance by the REACH partners, associated, donors mentioned on this map.

