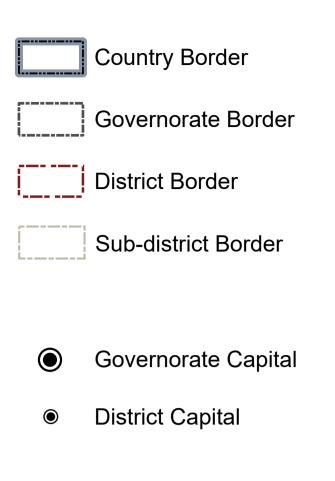
REFERENCE MAP



Lake/River

- —— Primary Road
- Secondary Road
- ----- Railway

Administrative boundaries: Iraq Central Statistics Office. Modified by OCHA Settlements: OCHA

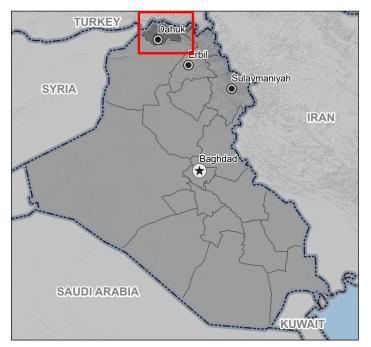
Settlements: OCHA Roads and railways: © OpenStreetMap contributors, OCHA Water areas: © OpenStreetMap contributors,

OCHA Coordinate System: WGS 1984 UTM Zone 38N

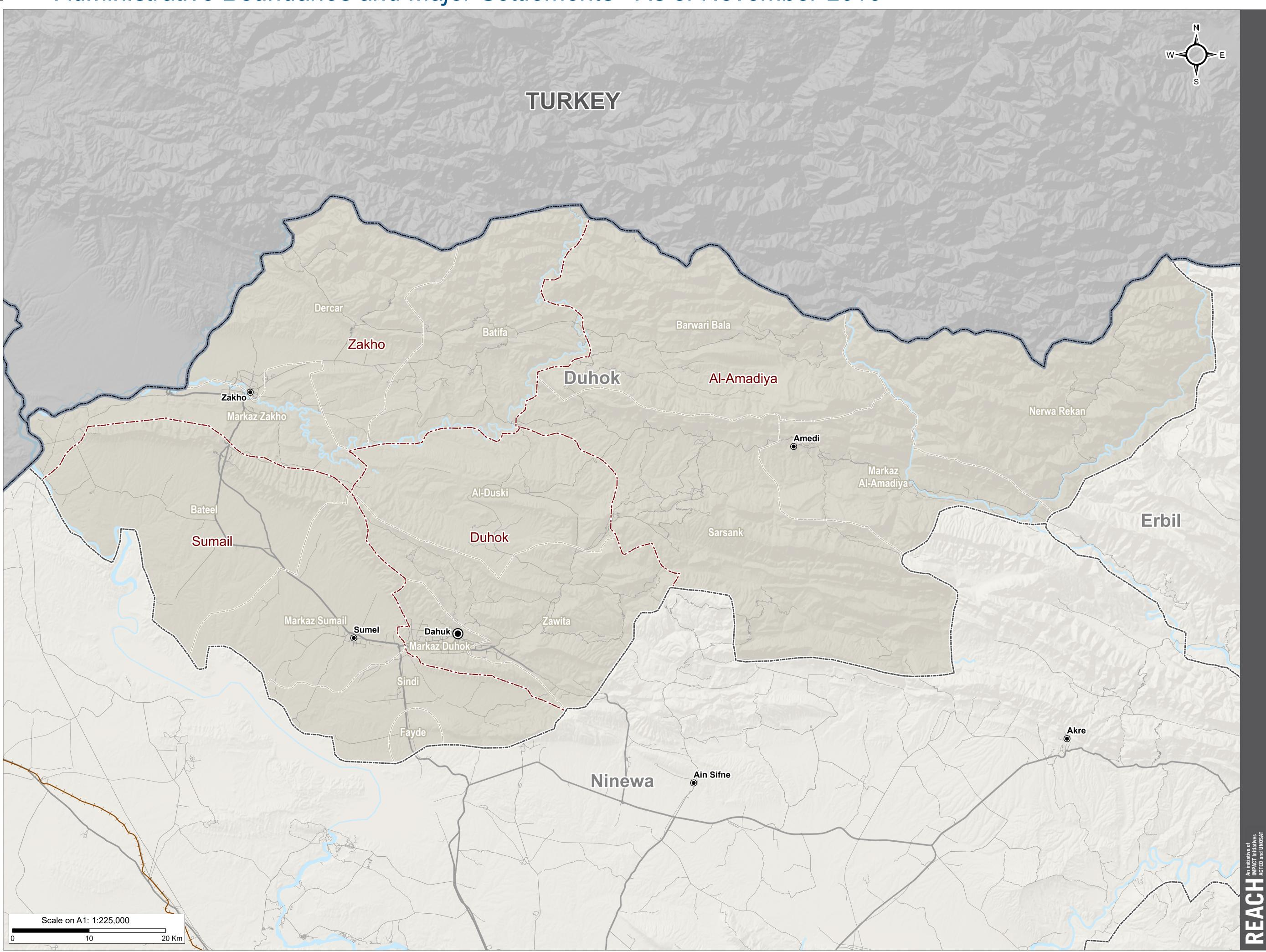
38N Contact : iraq@reach-initiative.org File: REACH_IRQ_Map_REF_Duhok_ AdminBoundaries_17NOV2019_A1

AdminBoundaries_17NOV2019_A1

Note: Data, designations and boundaries contained on this map are not warranted to be error-free and do not imply acceptance by the REACH partners, associates or donors mentioned on this map.



IRAQ - Duhok Governorate *Administrative Boundaries and Major Settlements - As of November 2019*



For Humanitarian Purposes Only Production date : 17 November 2019