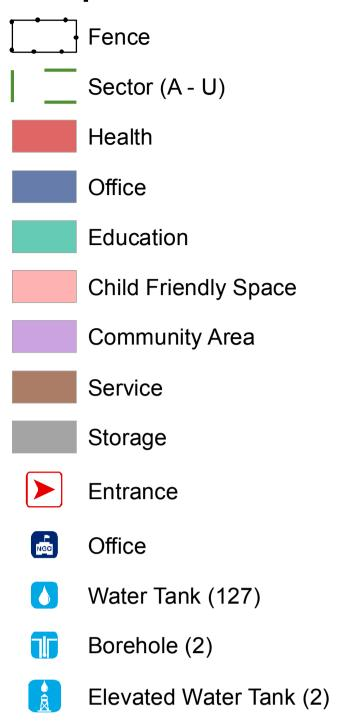
CAMP COORDINATION

## Camp Infrastructure



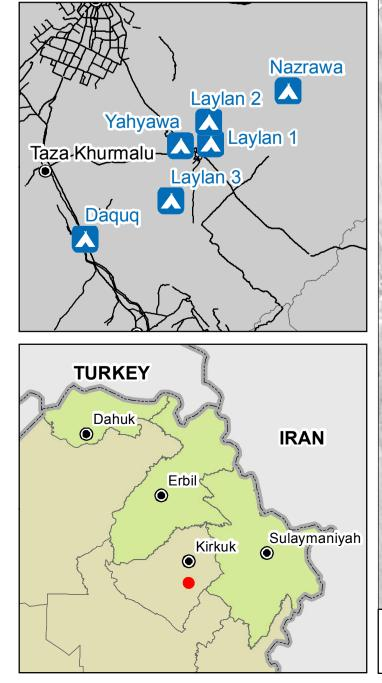
GPS Coordinates of Camp Location: Longitude: 44° 22' 49.591" E (44.38044) Latitude: 35° 14' 4.914" N (35.2347)

*Thematic Data: - 23/5/2017 REACH Administrative boundaries: GADM* 

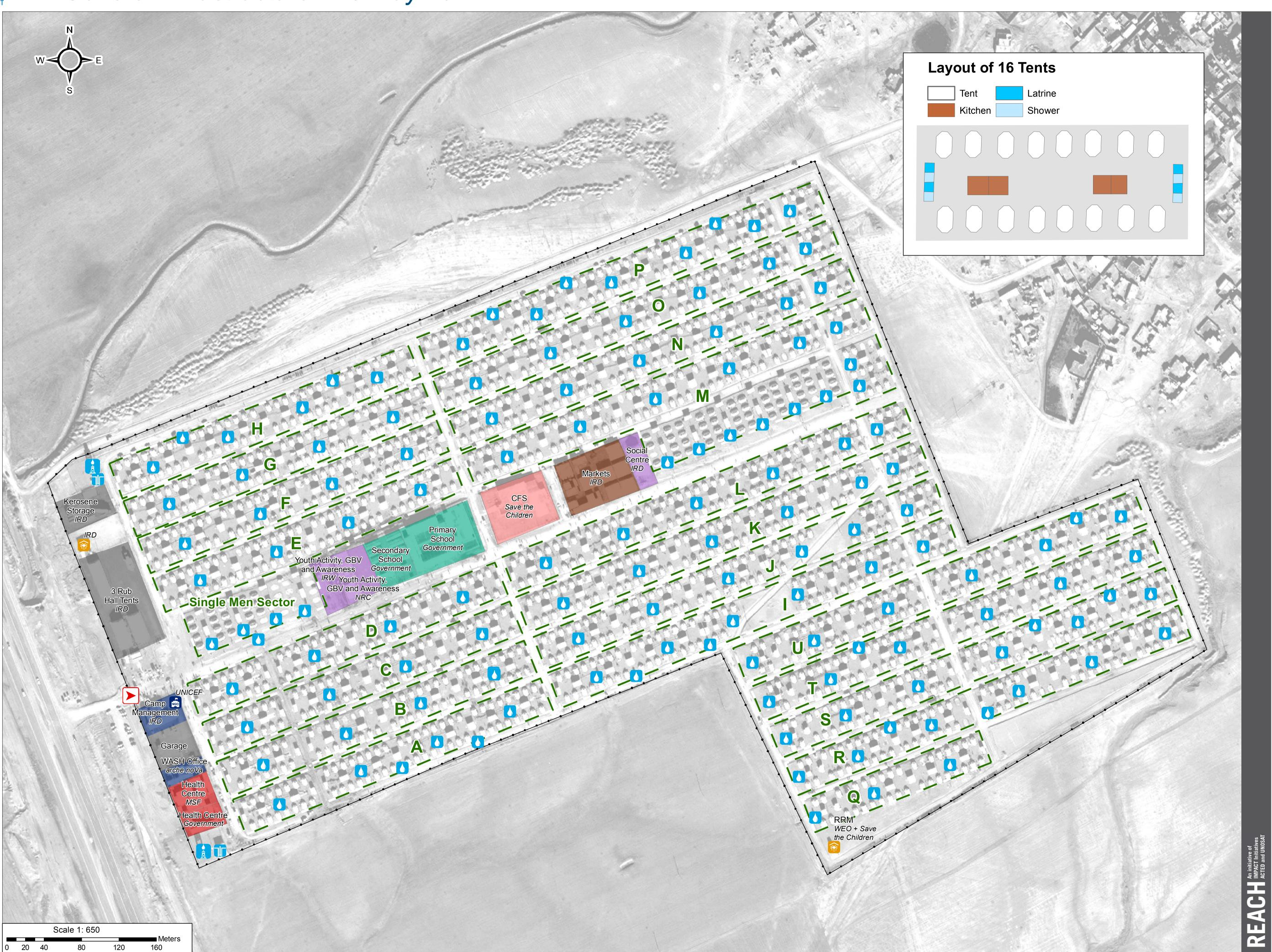
Satellite Imagery: WorldView-3 from 2/1/2017 Copyright: DigitalGlobe, Inc Source: US Department of State, Humanitarian Information Unit, NextView License

Projection: WGS 1984 UTM Zone 38N Contact : iraq@reach-initiative.org File: IRQ\_MAP\_IDP\_Daquq\_24May2017

Note: Data, designations and boundaries contained on this map are not warranted to be error-free and do not imply acceptance by the REACH partners, associates or donors mentioned on this map.



## **IRAQ - Kirkuk Governorate - Daquq Camp** *General Infrastructure - 23 May 2017*



## For Humanitarian Purposes Only Production date : 24 May 2017