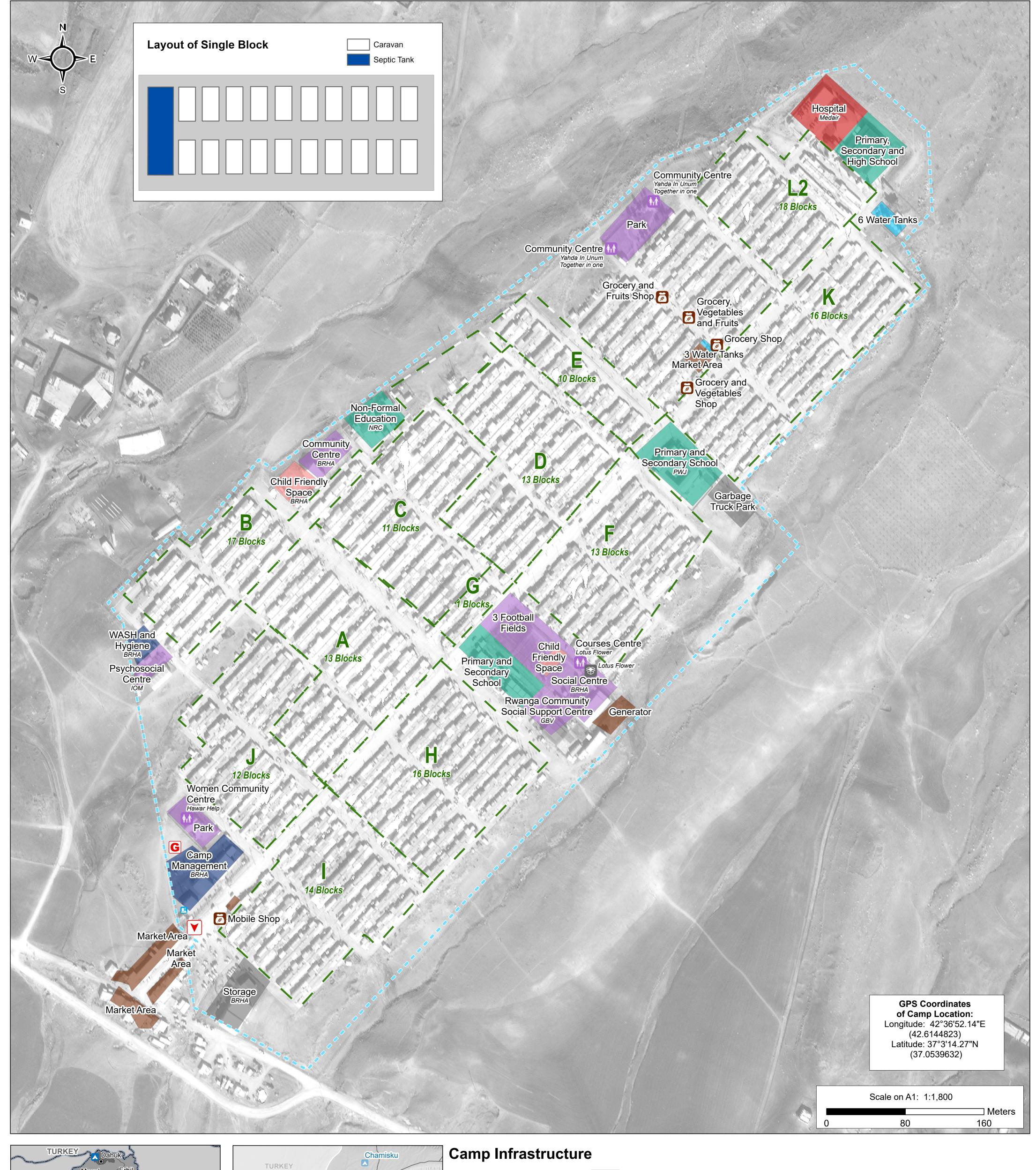
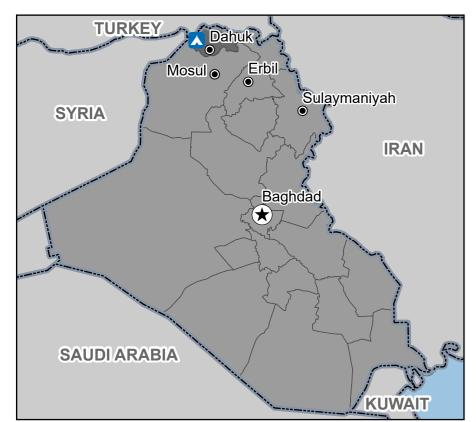
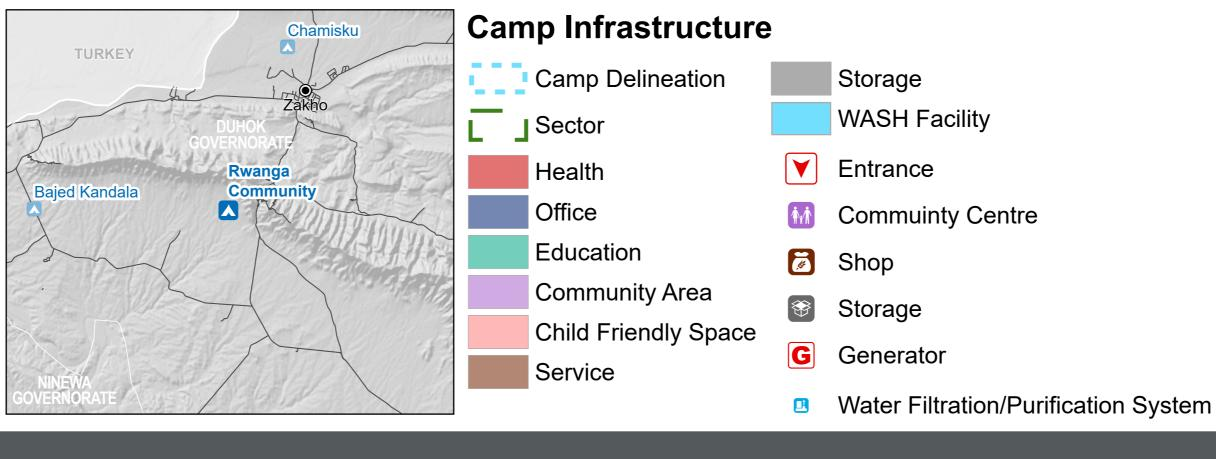
## IRAQ - Duhok - Rwanga Community Camp

For Humanitarian Purposes Only Production date: 11 August 2020

General Infrastructure - Updated 10 March 2020







Thematic Data: 10/03/2020 - REACH Administrative boundaries: GADM, OCHA

Satellite Imagery: WorldView-2 from 26/01/2020 Copyright: ©2020, DigitalGlobe Source: US Department of State, Humanitarian Information Unit, NextView License

Coordinate System: WGS 1984 UTM Zone 38N

Contact: iraq@reach-initiative.org
File: REACH\_IRQ\_Map\_IDP\_Rwanga
Community\_11Aug2020

Note: Data, designations and boundaries contained on this map are not warranted to be error-free and do not imply acceptance by the REACH partners, associates, donors mentioned on this map.