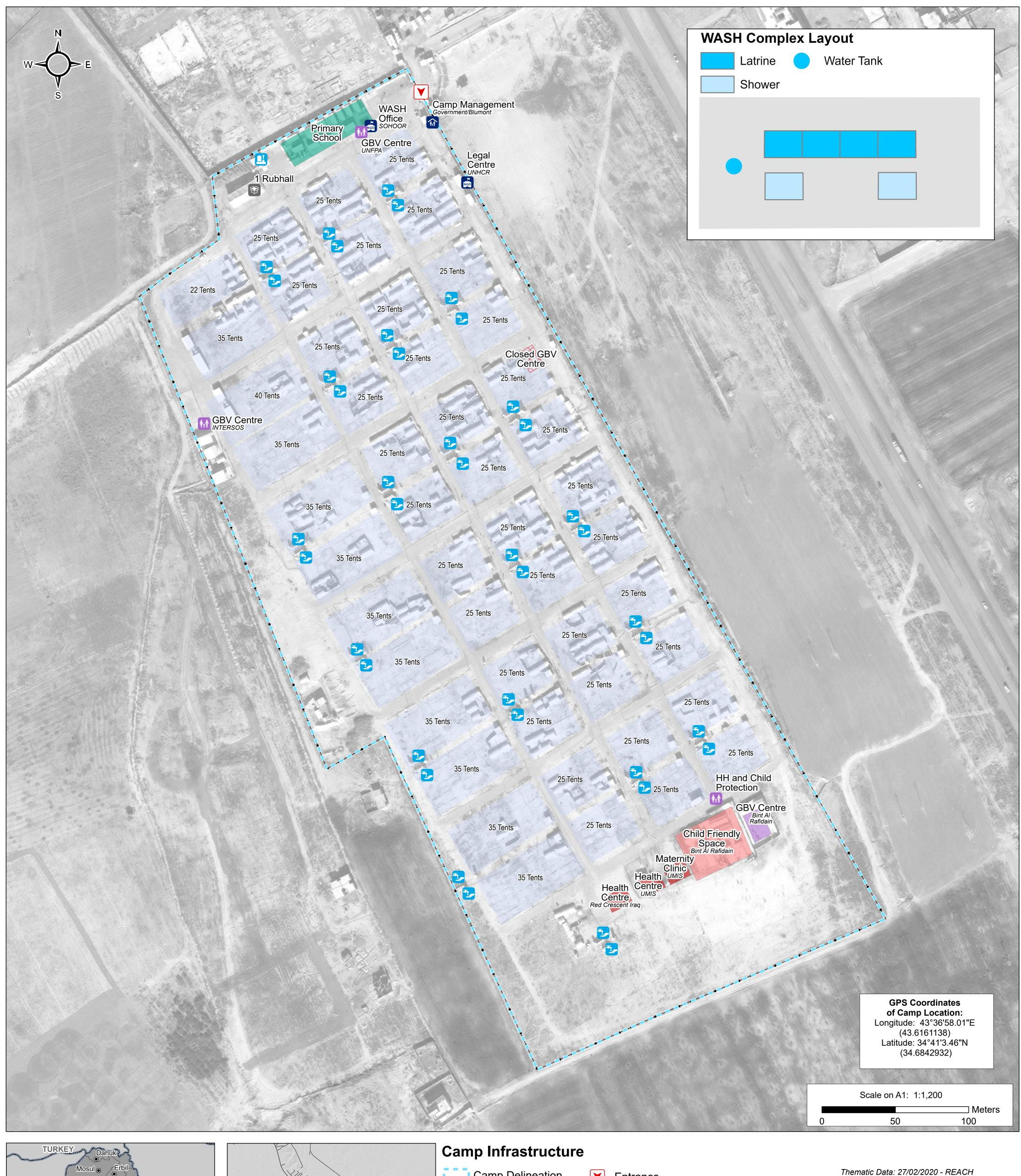
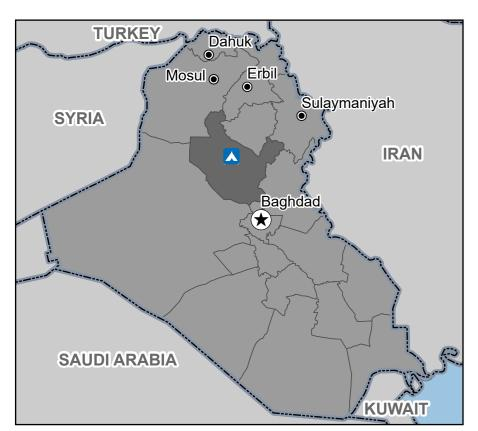
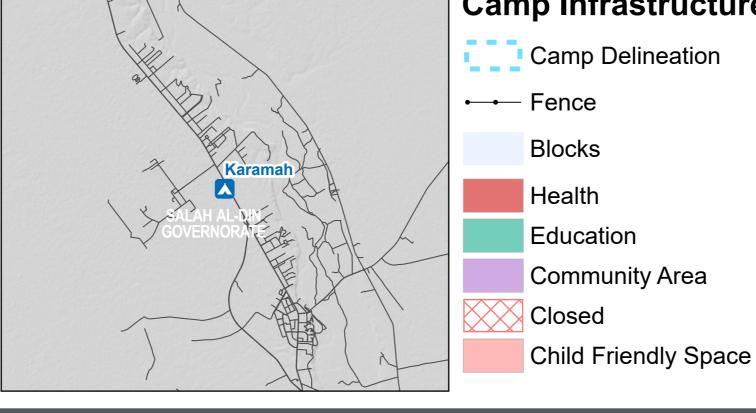
## IRAQ - Salah Al-Din - Karamah Camp

For Humanitarian Purposes Only Production date: 11 August 2020

General Infrastructure - Updated 27 February 2020









WASH Complex (40)

Water Filtration/Purification System (1)

Satellite Imagery: WorldView-3 from 06/01/2020
Copyright: ©2020, DigitalGlobe
Source: US Department of State, Humanitarian
Information Unit, NextView License

Ty Centre

Coordinate System: WGS 1984 UTM Zone 38N

Contact: iraq@reach-initiative.org
File: REACH\_IRQ\_Map\_IDP\_Karamah\_11Aug2020

Administrative boundaries: GADM, OCHA

Note: Data, designations and boundaries contained on this map are not warranted to be error-free and do not imply acceptance by the REACH partners, associates, donors mentioned on this map.