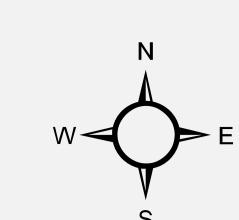
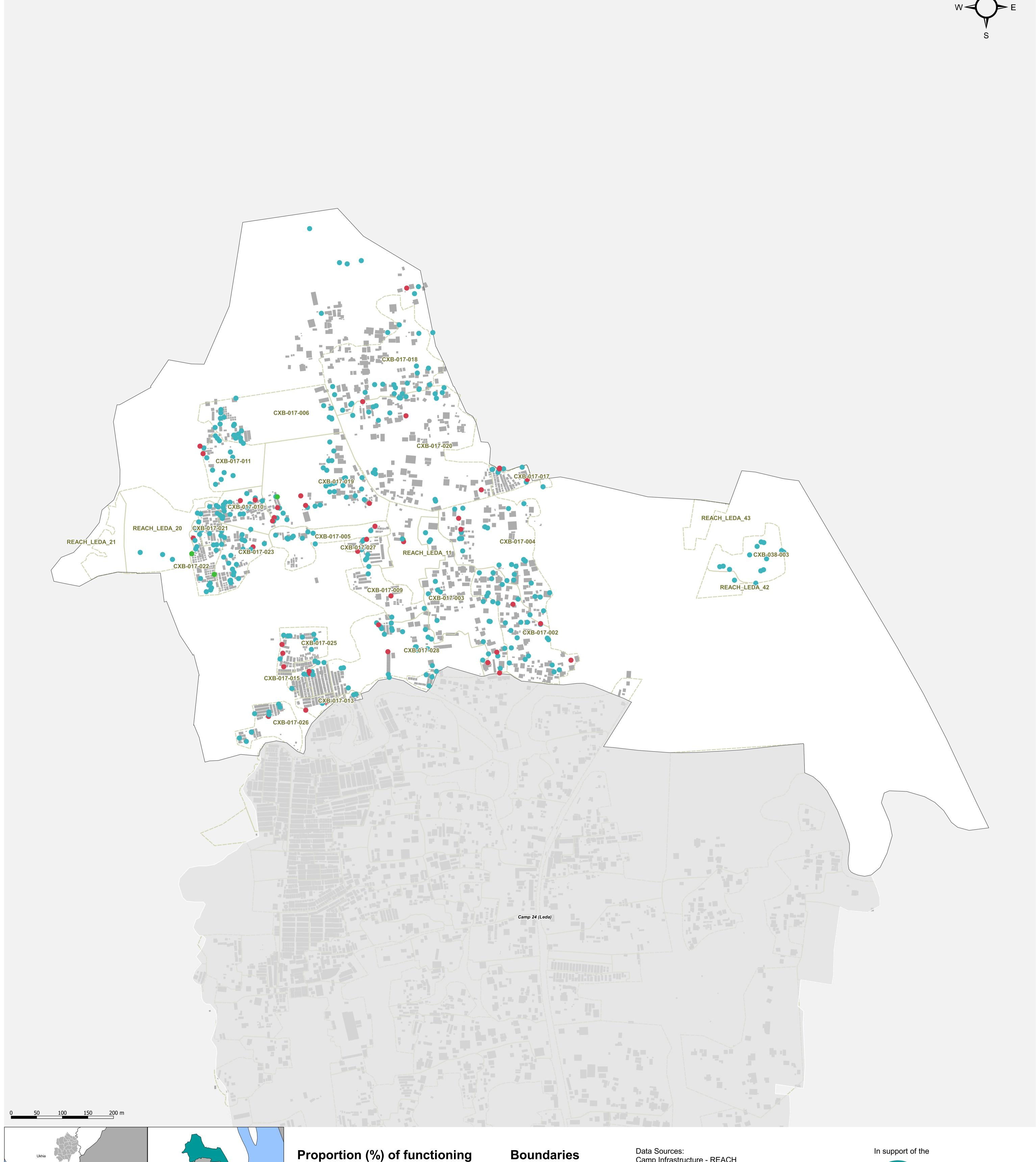
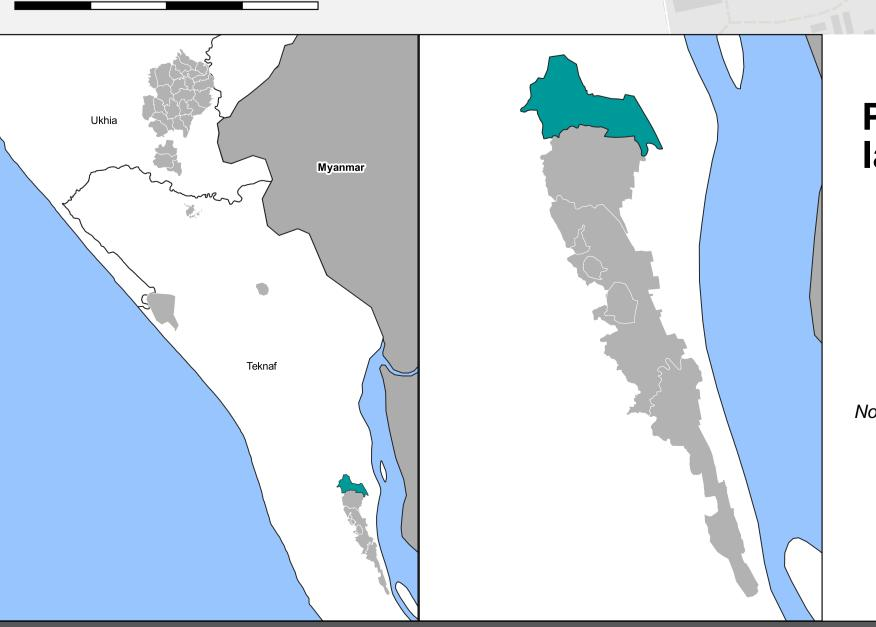
For Humanitarian Purposes Only Production date: 10.09.2018







## Proportion (%) of functioning latrines in each block

- 0 25%
- 25 50%
- 50 75%
- 75 100%

Note: Each point represents one block of latrines

Camps

Mahjee blocks

Shelters

Camp Infrastructure - REACH Shelter Footprints - OSM Camp / Majhee / Admin Boundaries - ISCG / IOM / OCHA

Coordinate System: WGS 1984 UTM Zone 46N Projection: Transverse Mercator
Contact: reach.mapping@impact-initiatives.org





Note: Data, designations and boundaries contained on this map are not warranted to be error-free and do not imply acceptance by the REACH partners, associated, donors mentioned on this map.