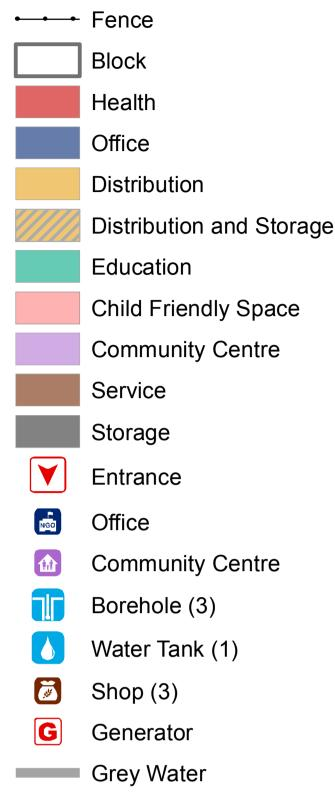


### **Camp Infrastructure**



**GPS** Coordinates of Camp Location Longitude :43° 14' 12.803" E (43.23689) Latitude: 36° 38' 51.682" N (36.647689)

## *Thematic Data: 11/5/2017 - REACH Administrative boundaries: GADM*

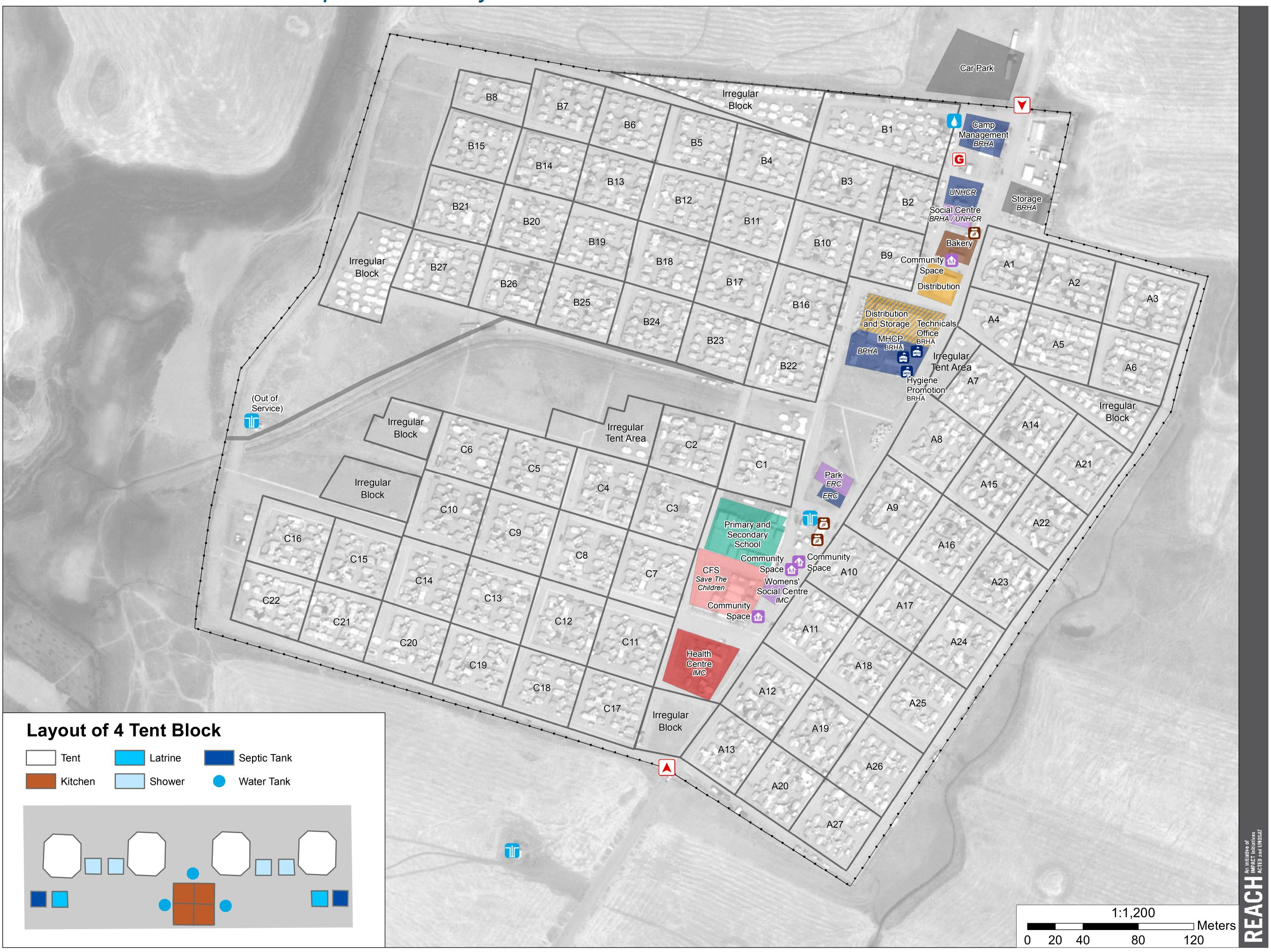
Satellite Imagery: Pleiades from 25/06/2016 Copyright: CNES Source: Airbus DS

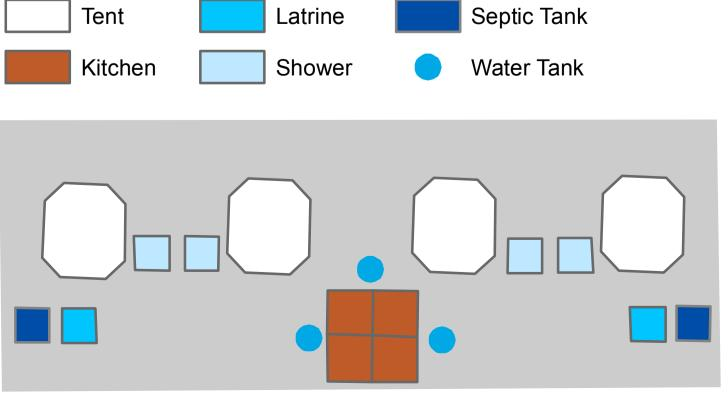
## Projection: WGS 1984 UTM Zone 38N Contact : iraq@reach-initiative.org File: IRQ\_Map\_IDP\_Garmawa\_14May2017

Note: Data, designations and boundaries contained on this map are not warranted to be error-free and do not imply acceptance by the REACH partners, associates or donors mentioned on this map.



# **IRAQ - Garmawa Camp** General Infrastructure - Updated 11 May 2017





#### For Humanitarian Purposes Only Production date: 14 May 2017