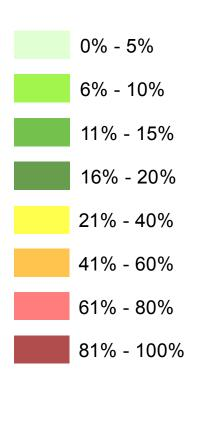
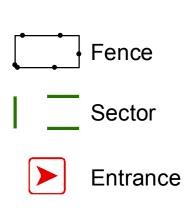


#### Blocked Toilets (%) in Housing Blocks and Communal Buildings





Thematic Data: 18/01/2016 - REACH Administrative boundaries: GADM Background imagery: Airbus 26/02/2016 Projection: WGS 1984 UTM Zone 38N

Contact : iraq@reach-initiative.org File: IRQ\_Map\_IDP\_Dawudiya\_Blocked Toilets\_8June2016

Note: Data, designations and boundaries contained on this map are not warranted to be error-free and do not imply acceptance by the REACH partners, associates or donors mentioned on this map.



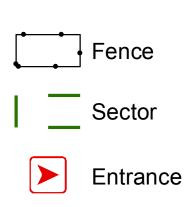
# **IRAQ - Duhok Governorate - Dawudiya** WASH Facilities - Blocked Toilets - May 2016



## CAMP COORDINATION AND CAMP MANAGEMENT

#### Overflowing Toilets (%) in Housing Blocks and Communal Buildings





Thematic Data: 18/01/2016 - REACH Administrative boundaries: GADM Background imagery: Airbus 26/02/2016 Projection: WGS 1984 UTM Zone 38N

Contact : iraq@reach-initiative.org File: IRQ\_Map\_IDP\_Dawudiya\_Overflowing Toilets\_8June2016

Note: Data, designations and boundaries contained on this map are not warranted to be error-free and do not imply acceptance by the REACH partners, associates or donors mentioned on this map.

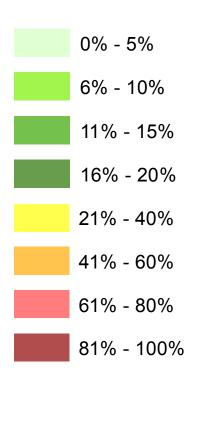


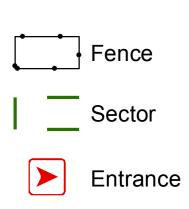
# **IRAQ - Duhok Governorate - Dawudiya** WASH Facilities - Overflowing Toilets - May 2016



# CAMP COORDINATION AND CAMP MANAGEMENT

#### Non-functioning Showers (%) in Housing Blocks and Communal Buildings

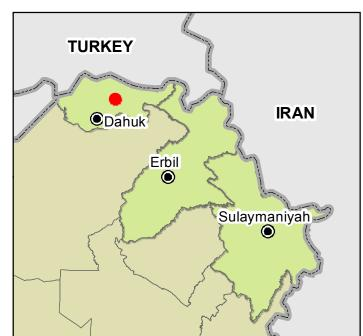




*Thematic Data: 18/01/2016 - REACH Administrative boundaries: GADM Background imagery: Airbus 26/02/2016 Projection: WGS 1984 UTM Zone 38N* 

Contact : iraq@reach-initiative.org File: IRQ\_Map\_IDP\_Dawudiya\_Non FunctioningShowers\_8June2016

Note: Data, designations and boundaries contained on this map are not warranted to be error-free and do not imply acceptance by the REACH partners, associates or donors mentioned on this map.



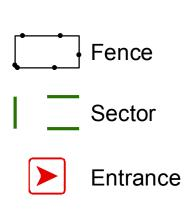
# **IRAQ - Duhok Governorate - Dawudiya** WASH Facilities - Non-functioning Showers - May 2016



## CAMP COORDINATION AND CAMP MANAGEMENT

### Non-functioning Tap Stands (%) in Housing Blocks and Communal Buildings

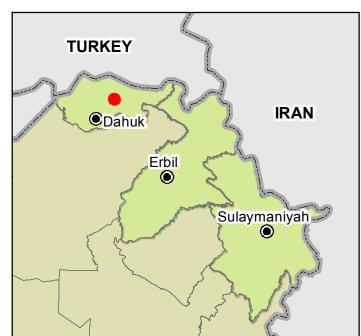




Thematic Data: 18/01/2016 - REACH Administrative boundaries: GADM Background imagery: Airbus 26/02/2016 Projection: WGS 1984 UTM Zone 38N

Contact : iraq@reach-initiative.org File: IRQ\_Map\_IDP\_Dawudiya\_Non FunctioningTaps\_8June2016

Note: Data, designations and boundaries contained on this map are not warranted to be error-free and do not imply acceptance by the REACH partners, associates or donors mentioned on this map.



# **IRAQ - Duhok Governorate - Dawudiya** WASH Facilities - Non-functioning Tap Stands - May 2016

