

Wau Snapshot

Wau County, Western Bahr el Ghazal State, South Sudan

Summary

Wau protection of civilians site (PoC) was established in April 2014 following the oubreak of violence.

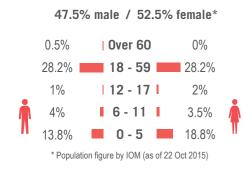
- In the past months no new arrivals were recorded and only one household left the site.
- In the PoC the situation was reported to be stable and peaceful by the camp manager.

Data was provided by IOM DTM (as of 01/10/2015) and and camp manager (as of 02/10/2015) spatial data was provided by REACH (as of 29/07/2015).

Implementing Agencies



Demographics



Site Overview

1st largest groupRubkona CountyOther large groupsNot specified

MAT CCCM Mechanisms

The following structures are in place:

Chiefs' committeeWomen's committee

(hygiene committee)

✓ Drainage committee

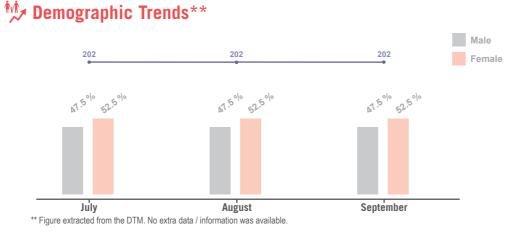
✓ Site management committee



Reported Priority Needs

Priority needs were reported and ranked by camp management as:

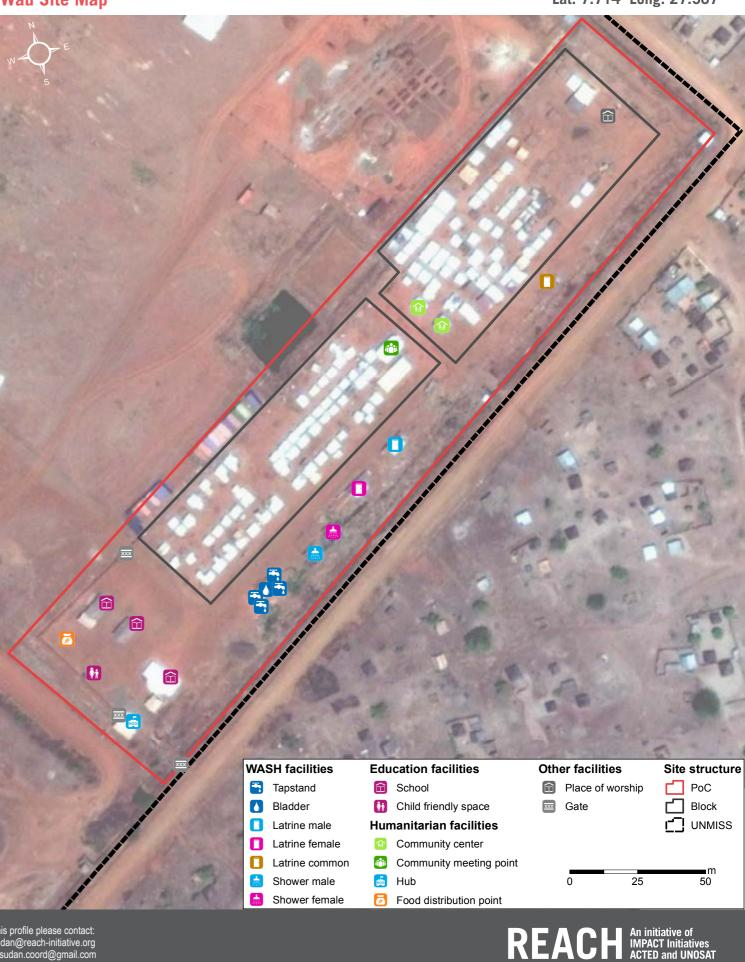
- Health services
- 2 Education (text books for all grades)
- **3** WASH and NFI



Sectoral Overview		Target***	Achieved	
Food	Food accessible on-site	Yes	Yes	
	Markets physically accessible from site	Yes	Yes	
Health	Health services are available on-site or within walking distance	Yes	Yes	
CCCM	Average open area per person	min. 30 m ²	47.4 m ²	
Shelter	% of families living in rakoobas/tukul	min 75%	less than 75%	
	% of families living in makeshift shelters	0%	0%	
	Average number of individuals per tent	max 5	1.6	
	Average covered area per person****	min 4.2 m ²	10.8 m ²	
Water Sanitation	Liters of water available per person per day	min 15 L	more than15 L	
	# of persons per latrine (m/f)	max 20	101	
	# of persons per shower (m/f)	max 20	N/A	

*** Targets are based on minimum standards agreed with the CCCM Cluster • Target reached , • Target more than 50% reached, • Target less than 50% or not at all reached. • No data **** Wau PoC shelters averagely measure 17.5 m²

Wau Site Map



CCCM CLUSTER

For more information on this profile please contact: REACH Initiative: south.sudan@reach-initiative.org CCCM Cluster: cccmsouthsudan.coord@gmail.com

South Sudan Displacement Crisis

October 2015

Lat: 7.714 Long: 27.967