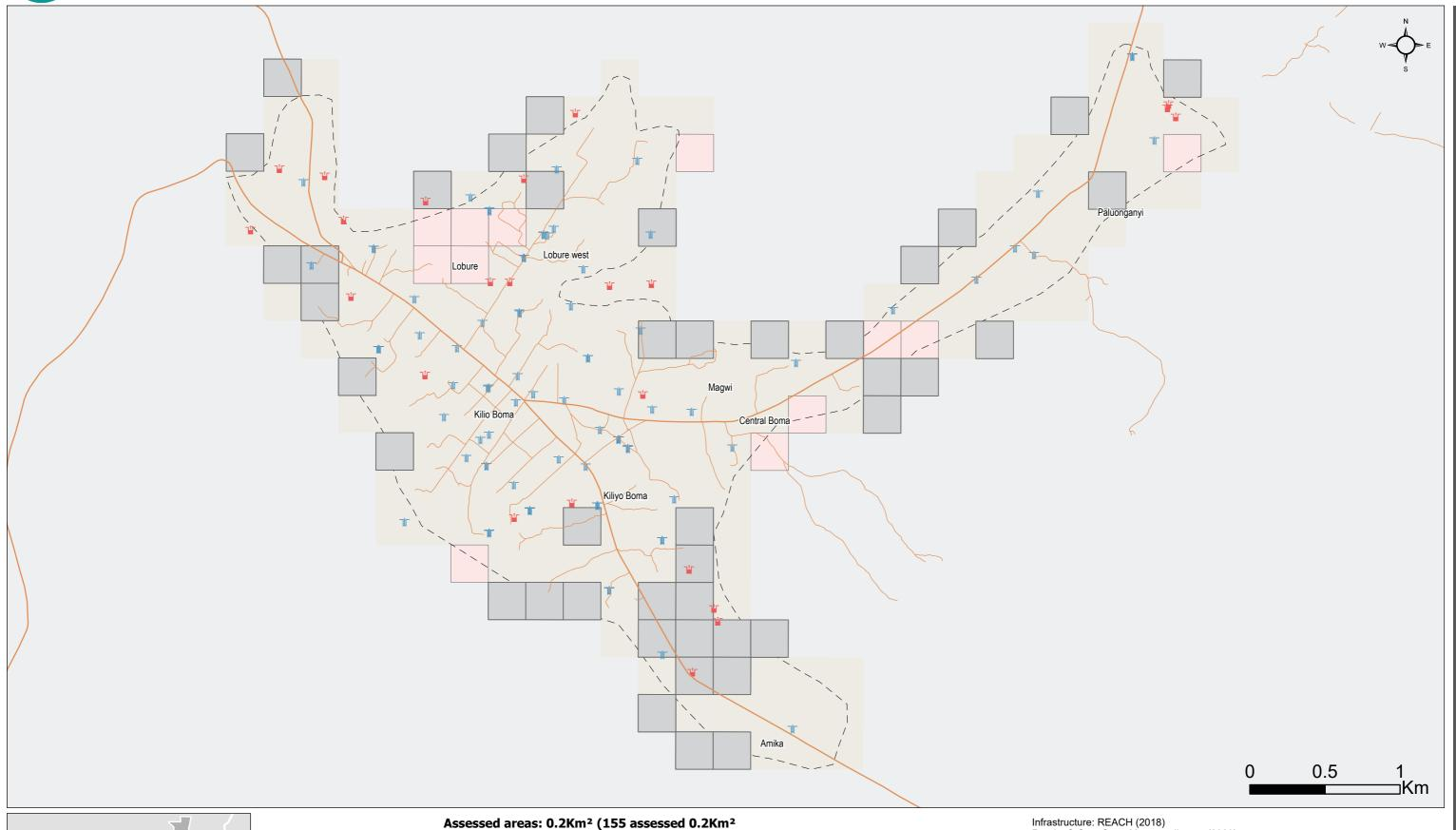
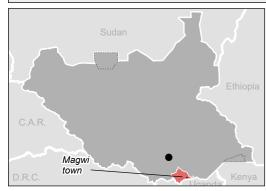

## **SOUTH SUDAN - Eastern Equatoria State, Magwi County** Magwi town WASH Infrastructure-Water Source - As of 18 May 2021

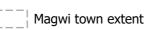


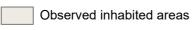




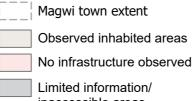
**Water Source** 

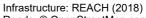
Roads





inaccessible areas





Roads: © OpenStreetMap contributors (2020)
Coordinate System: WGS 1984 UTM Zone 36N
File: REACH\_SSD\_Map\_WASH\_Infra\_Magwi\_Town\_Water\_Source\_May2021

Contact: south.sudan@reach-initiative.org

Note: Data, designations and boundaries contained on this map are not warranted to be error-free and do not imply acceptance by the REACH partners, associates, donors mentioned on this map.



