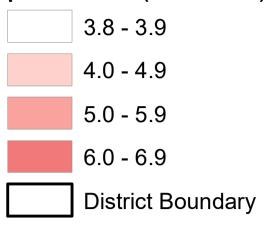
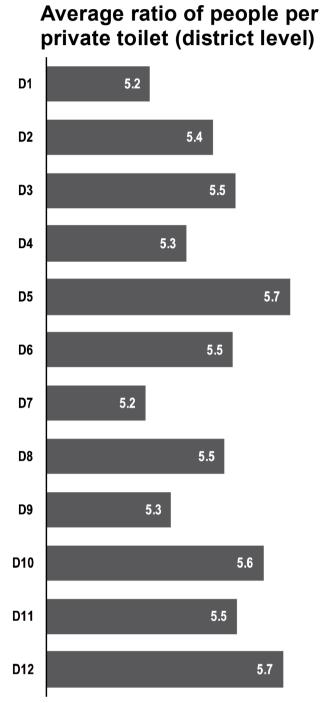


Average ratio of people per private toilet (block level)



Block level figures are calculated by taking the total number of people reported in that block divided by the total number of private toilets in that same block. This method remains the same for figures at the district and camp level.



Average ratio of people per private toilet (camp level): 5.5

Data Sources: UNHCR, UNICEF, REACH

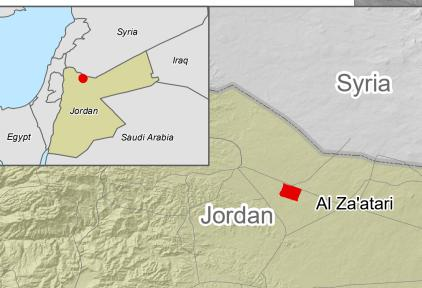
Satellite Acquisition Date: 30/06/2016 by DigitalGlobe Provided by: UNOSAT

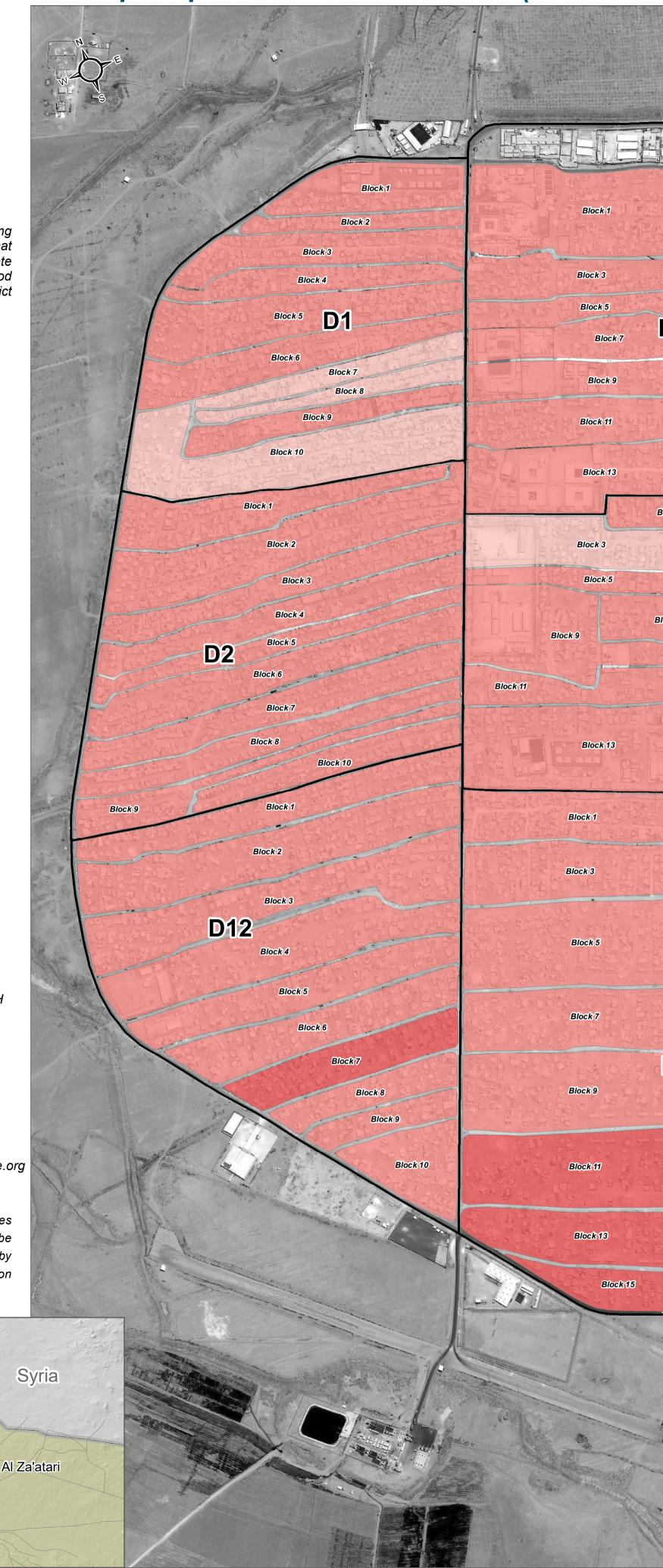
Projection: WGS 1984 UTM Zone 37N

File: REACH_JOR_Map_Zaatari_PWIA_ People_Per_Toilet_Mar2017

Contact: jordan.mapping@reach-initiative.org

Note: Data, designations and boundaries contained on this map are not warranted to be error-free and do not imply acceptance by partners, associates or donors mentioned on this map.





					A REAL PROPERTY OF A REAL PROPER
					The second second
D3	Block 2	Block 1	Block 2	Block 1	
	Block4	Block 3	Block4		
	Block 6 Block 8	Block 5 Block 7	Block 6 Block 8	Block 3	Block 4
	Block 10	Block 9	Block 10	Block 5	Block 6
	Block 12	Block 11	Block 12	Block 7	D6 Block 8
	Block 14	Block 13	Block 14		
Block 1	Block 2	Block 15	Block 16	Block 9	Block 10
医生活的	Block 4	Block 17	D5 Block 18	Block 11	Block 12
Block 7 D4	Block 6	Block 19	Block 20		
	Block 8			Block 13	Block 14
	Block 10	Block 21	Block 22	Block 15	Block 16
日期	Block 12			Block 17	Block 18
	Block 2	Block 1	Block 2	Block 1	
	Block 4	Block 3			Block 2
D11			Block/4	Block 3	Block 4
	Block 6	Block 5	Block 6	Block 5	Block 6
	Block 8	Block 7	Block 8	Block 7	Block 8
	Block 10	Block 9 D1	Block 10		Block 10
	Block 12	Block 11	Block 12	Block 11	Block;12
	Block 14	Block 13	Block 14	Block 13	Block 14
	Block 16	Block 15	Block 16	Block 15	Block 16
and the second s					-

For Humanitarian Purposes Only **Production Date: 12 June 2017**

