

WASH Site Profile - Jamtoli

Ukhiya, Cox's Bazar, Bangladesh (November 2017)

GPS Coordinates: 21.158286 92.144006



Summary

This profile provides an overview of water, sanitation and hygiene (WASH) infrastructure within Jamtoli in Ukhiya, Cox's Bazar. Primary data for this round was collected between 20 October and 9 November 2017. Findings should be considered indicative only.

Site Overview

of individuals: 30,375
of households: 5,274
of shelters: 2,962
of individuals
per shelter:

Key WASH Infrastructure

of latrines 1,298 (% functional): (75%)
% of safe latrines²: 59%
of handpumps (% functional):

of washrooms:

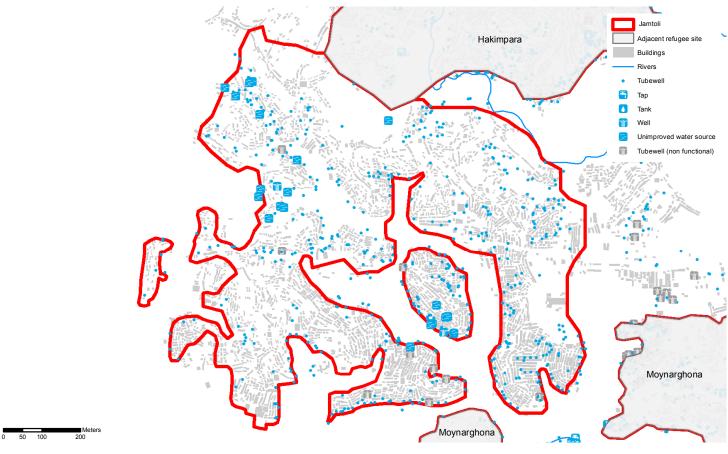
1,797

Location Map





Access to Water



Three most commonly identified types of water points, by functionality

96% Handpump/tubewell	82%	18%	
3% Unimproved water source	44%	56%	Functional Non-functional
1% Well	50%	50%	Tron fanoachar

Key sectoral achievements

	Target	Previous Round	Current Round	Achievement
# of people per functional hand pump	max. 500 ³	157	74	
% of shelters within 200 metres of a functional hand	100%	100%	100%	

Targets based on WASH Sector Standards/Indicators for the Rohingya response, Sphere Minimum Standards/Indicators as well as Department of Public Health and Environment (DPHE) Minimum Standards/Indicators • Minimum standard/indicator reached, • 75%-99% minimum standard/indicator reached, • 50-74% minimum standard/indicator reached, • Less than 50% of minimum standard/indicator reached

¹ REACH enumerators conducted a full sweep of all sites and camps (as per boundaries defined by ISCG) and used an Open Data Kit (ODK) form to log all key infrastructure observed during this sweep, with further details to be logged for WASH infrastructure. ² Safe refers to fully covered latrines (i.e. a latrine with four walls, a roof and a door) ³ This target is based on standards for the medium and long term (3 months +), for the immediate phase (0-3 months) it is 1000. ⁴ The distance is based on standards for the long term (6 months+), for the immediate phase (0-3 months) it is 750 metres and for the medium phase (3-6 months) 500 metres.



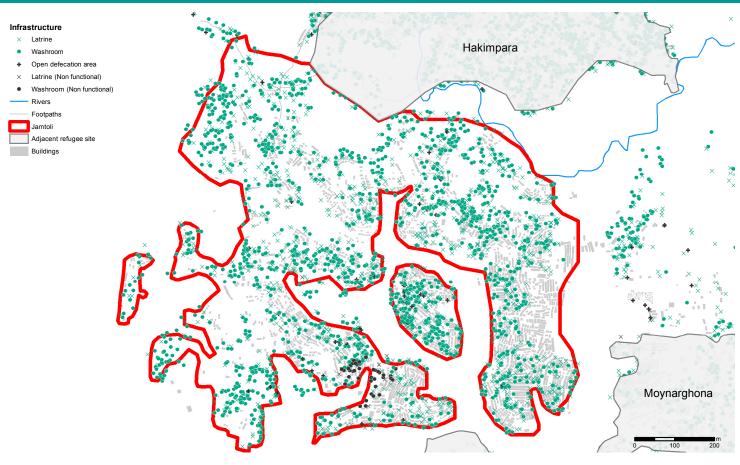


WASH Site Profile - Jamtoli





Sanitation



Latrine characteristics

% of functional/non-functional latrines



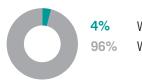
75% functional (non-full) latrines25% non-functional latrines

% of safe/unsafe latrines:



59% Safe (roof, door, wall)41% Unsafe

% of latrines with/without lights



With lights Without lights

Key sectoral achievements

	Target	Previous Round	Current Round	Achievement
# of people per functional (non-full) latrine	max. 50 ⁴	72	31	
# of people per safe latrine	N/A	40	149	N/A
% of shelters within 50 meters to a functional (non-full) latrine	100%	36%	99%	
% of latrines that are at least 10 meters away from a water point	100%	72%	69%	

Targets based on WASH Sector Standards/Indicators for Rohingya response, Sphere Minimum Standards/Indicators as well as DPHE Minimum Standards/Indicators as

⁴This target is based on standards for the long term (6 months +), for the immediate phase (0-3 months) it is 100 and for the medium phase (3-6 months) 75.



