
CAMP COORDINATION AND CAMP MANAGEMENT



Thematic Data: 05/09/2019 - REACH Administrative boundaries: GADM, OCHA

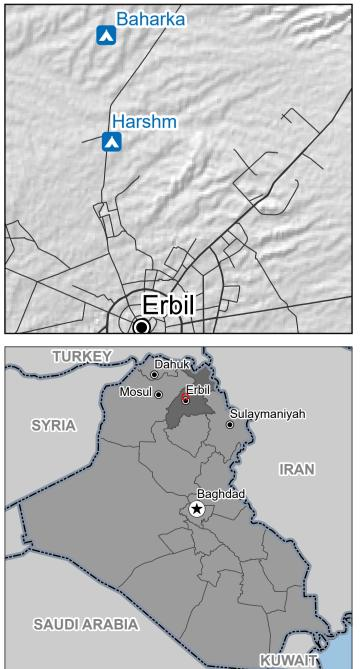
Satellite Imagery: WorldView-3 26/12/2018 Copyright: © 2018, Digital Globe Source: US Department of State, Humanitarian Information Unit, NextView License

Projection: WGS 1984 UTM Zone 38N

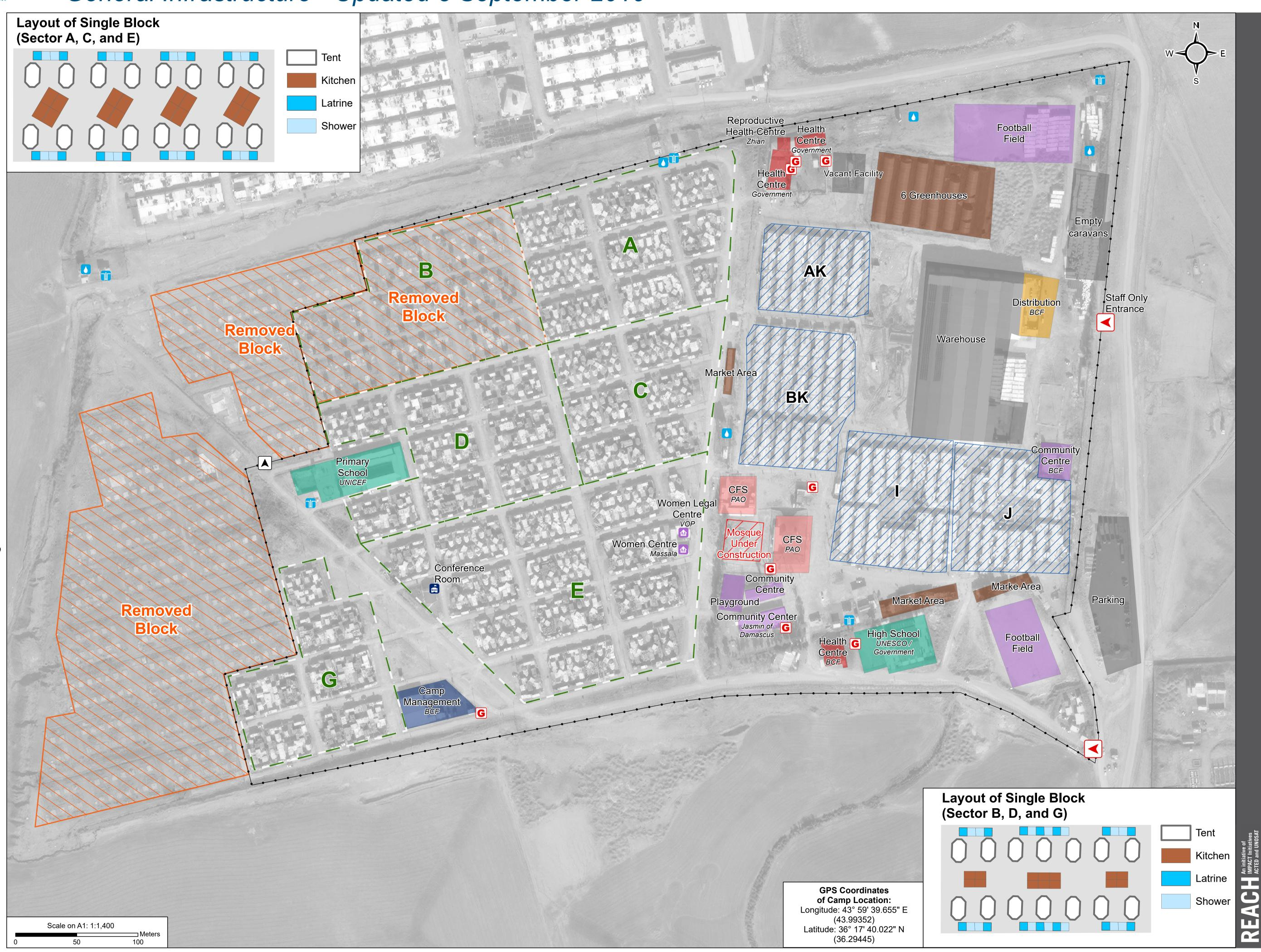
Contact : iraq@reach-initiative.org

REACH_IRQ_Map_IDP_Baharka_24Sep2019

Note: Data, designations and boundaries contained on this map are not warranted to be error-free and do not imply acceptance by the REACH partners, associates or donors mentioned on this map.



IRAQ - Erbil Governorate - Baharka Camp *General Infrastructure - Updated 5 September 2019*



For Humanitarian Purposes Only Production date: 24 September 2019